# Stey Fell Date Knockeans 297 Hill Time 53 50

# Lairdmannoch Energy Park





## Viewpoint 23 - Cairnharrow

**Viewpoint Data** 

Grid Reference 253337, 556130 Elevation 452m AOD

Wireframe/Photograph

Height above ground Camera and Lens Canon 5D Mark II with fixed 50mm lens

19/09/2024 15:57

### **Proposed Turbine Information**

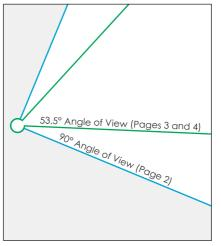
Hub Height Blade Tip Height 98.5m

**Predicted Visibility, Distance and Direction**Number of Turbine Tips Visible\*

9 Number of Turbine Hubs Visible

Distance to Nearest Turbine 12.08km Direction to Site Centre

Proposed Turbine Consented Turbine Operational Turbine

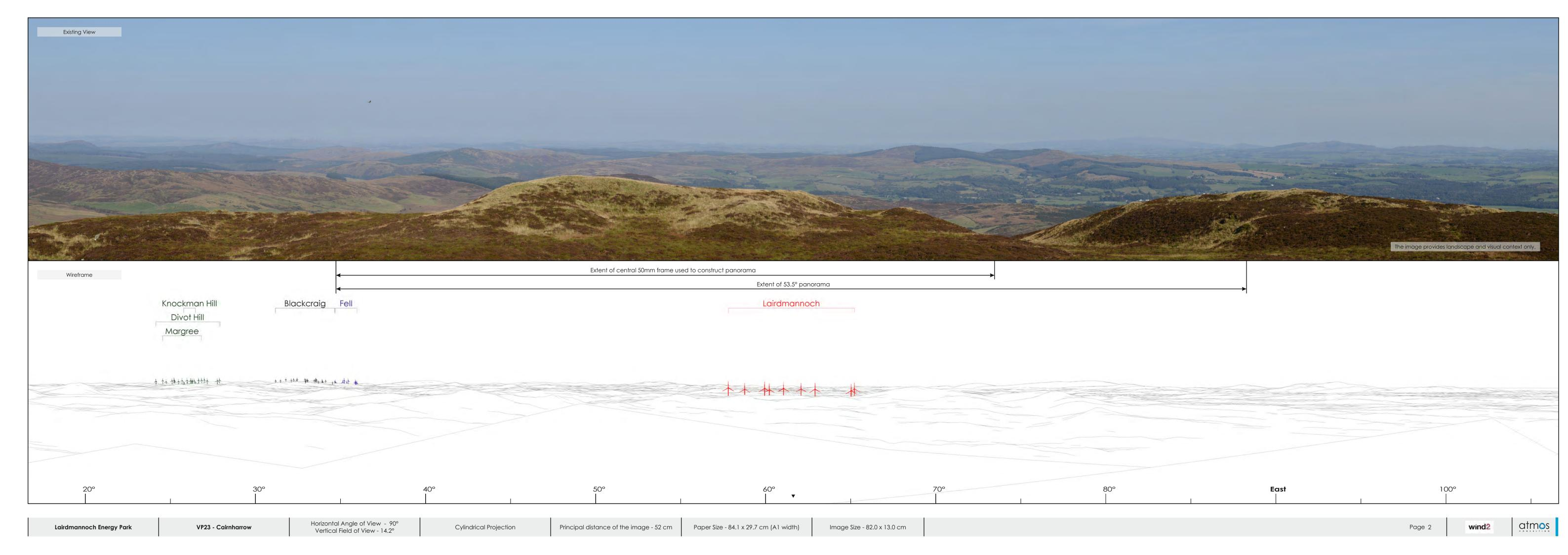


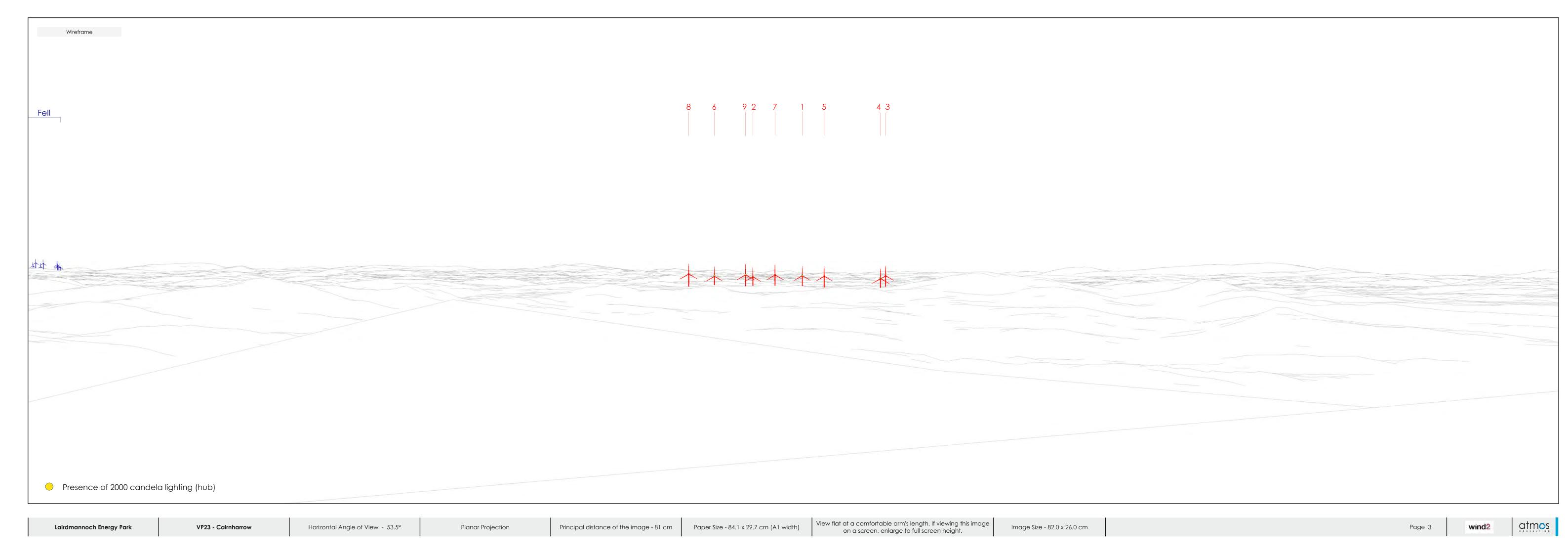


Tripod location











Lairdmannoch Energy Park

VP23 - Cairnharrow

Horizontal Angle of View - 53.5°

Horizontal Angle of View - 53.5°

Planar Projection

Principal distance of the image - 81 cm

Page 4

View flat at a comfortable arm's length. If viewing this image on a screen, enlarge to full screen height.